

# World Journal of Pharmaceutical and Life Sciences WJPLS

www.wjpls.org



# GIS AIDED MICRO LEVEL RESOURCE MANAGEMENT- A CASE STUDY OF VETAPALEM MANDAL OF PRAKASAM DISTRICT, ANDHRA PRADESH, INDIA.

### Dr. Prem Kumar Dara\*

Associate professor, Department of Natural Resource Management, Gambella University, Ethiopia.

\*Corresponding Author: Dr. Prem Kumar Dara

Associate professor, Department of Natural Resource Management, Gambella University, Ethiopia.

Article Received on 19/03/2017

Article Revised on 10/04/2017

Article Accepted on 01/05/2017

SJIF Impact Factor: 4.223

### **ABSTRACT**

Development of any region depends upon proper planning and utilization of its natural resources. The essential component in planning is the availability of reliable and up-to-date database of existing resources and their spatial extent. Geospatial technologies, viz, GIS, remote sensing, GPS play a key role in generating timely and reliable information for planning and decision making at all the levels for a region. The present study deals with the generation of integrated information system on natural, physical and demographic setup of Vetapalem Mandal of Prakasam District, India. An attempt is made to prepare a query based system under GIS environment (Arc/Infoand Arc/ View) using AutoCAD and remote sensing software (ERDAS). The thematic maps developed for the study are broad based suited to different users wherein provide mandal information at a quick instance and also acts as a store house of experts opinion.

**KEYWORDS:** Geospatial technologies, Remote Sensing, GIS, Arc/info, Arv/View, ERDAS, Thematic maps.

### INTRODUCTION

The natural resources are finite and are essential for human survival. Over exploitation of these natural resources has led to serious environmental degradation throughout the world. Ineffective management and implementation of unsystematic planning have accelerated the deterioration and depletion of these natural resources to a serious degree that, if no remedial actions are undertaken immediately the human kind has to face a disastrous situations in the near future. Therefore, natural resources management and planning is the need of the hour, necessary to bring about sustainable development (McCall,M.K,2002).

India is basically an agrarian country with 70% of population live on agriculture. Since the agriculture sector is the major contributor to the economy of the country, any shortage in the output of food production due to degradation of natural resources are now leading to all problems as anticipated. It is becoming a hindrance to economic development, and has led to riots at some places and migration of people from drought affected areas. Worst of all, water has been the reason for many regional disputes and bitter inter-state water conflicts.

In order to solve these problems, a long – term planning and management strategy is to be evolved and implemented on the basis of Natural resources management essential of effective control of water, soil,

air, and biodiversity (Ghosal, A and Ghosh, S., 1992). Recent technological advances in domain of Geospatial technologies are making considerable impact in planning activities (Arun Chaturvedi, Sexena R.K., Tamgade D.B, 2001).

These domain of planning is of prime importance for countries like India with varied geographic patterns, culture activities etc. The purpose of using GIS is that, maps provide an added dimension to data analysis which brings us one step closer to visualizing the complex pattern and relationships that characterize-real world planning and policy problems (*Kanse,S. 2001*).

### **Study Area**

The study area selected for the project is a part of Prakasam District of Andhra Pradesh. The study area is located in -15 $^{0}$  45'- 15 $^{0}$  53' latitudes and 80 $^{0}$  15' – 80 $^{0}$  24' longitudes with Chirala mandal on North, Chinnaganjam mandal on South, Bay of Bengal on East and Naguluppalapadu mandal on West.

### Objectives of the Work

The primary objectives of the present work are:

1. To generate database on natural, physical and demographic setup of Vetapalem Mandal from the analysis of data from satellite and different governmental organizations.

2. To prepare a user interactive information system, which facilitate the retrieval and query on spatial and non spatial database of the area for the planners in support of decision making.

#### Data used

Four types of data are mainly used, Remote Sensing data, topographical data, socio-economic data and climatologically data.

### **METHODOLOGY**

The methodology adopted for developing the user interactive information system of the study area is based on the analysis of the integrated database of both spatial and non-spatial data under GIS environment.

The spatial data is comprised of land use/land cover, Geomorphology, drainage, watershed, physiography, base details, slope, geology and soil maps. The nonspatial or attribute data is composed of socio-economic data collected from different government departments.

### **Data Types**

Basic data types used in creating all the GIS maps for the present study are

- 1. Topographical data
- 2. Thematic data
- 3. Field data
- Collateral data

### **Spatial Data**

The spatial data is derived from satellite sensing system and survey of India toposheets. The satellite sensor data of IRS-ID satellite, Survey of India toposheets are of 66A/5 and 66A/6 on 1:50,000 scale.

### **Attribute Data**

The collateral data used for this study are irrigation information, agricultural data, demographic details, industrial and other related environmental data acquired from various organizations

The spatial data related to the present work is broadly based on

- a) Satellite data derived themes
- b) Topographic sheets derived themes
- c) Attribute data based themes

## a). Satellite data derived themes Satellite Data Processing

In this study, the remote sensing data in the digital mode is used and is obtained by LISS III of IRS ID. Map of 1:50,000 scale obtained from SOI covering the entire study area is used to extract the Ground Control Points (GCPs) and to demarcate the boundary of study area. This information is then used for image registration of LISS III digitally using ERDAS software.

### Visual Interpretation

LISS III imagery of FCC mode is used for visual

interpretation to extract the thematic data by applying both pre-visual interpretation, ground-truthing and post visual interpretation techniques.

### **Generation of Thematic maps**

The thematic maps namely, land use/land cover, Geomorphology, geology, groundwater prospectus map and soil are generated from satellite digital hardcopy. The standard basic elements and key elements for visual interpretation are applied on this satellite hardcopy digital image so as to extract the entropy or information extent in accordance with the above thematic maps. At the end of the interpretation process the above thematic maps in the form of paper based maps are ready for subsequent scanning and automated digitization and then created a digital database for GIS data analysis.

### b). Topographic sheets derived themes

Creating a GIS spatial database is a complex operation, which involves data capture, verification and structuring processes. In the present study, the base layers generated from toposheets are,

- Base map (location map)
- Drainage map
- Transportation Network map
- Watershed map
- Physiography map
- Slope map

These paper-based maps are then converted to digital mode using scanning and automated digitization process. These maps are prepared to the scale and show the attributes of entities by different symbols or colouring. The location of entities on the earth's surface is then specified by means of an agreed co-ordinate system.

### c). Attribute data

Attribute data describe the characteristic of spatial features. Spatial data and attribute data in a GIS are typically linked through the feature Ids.

In the present study, the attribute data is comprised of socio-economic data and other field based information associated with spatial patterns.

### **Integration in GIS environment**

In GIS, topology is the term used to describe the geometric characteristic of objects, which do not change under transformations and are independent of any coordinate system. Topology consists of metric aspects of spatial relations, such as size, shape, distance and direction. The geometric relationship between spatial entities and corresponding attributes are very crucial for spatial analysis and integration in GIS.

In topology creation both the spatial and attribute data are linked from which different parameter maps are generated. These maps depict the spatial distribution of non-spatial information on spatial locations. The final maps are brought into Arc View software to prepare a

conceptual query based information model comprising all the spatial and non-spatial data sets in integrated format.

The following are few themes derived based on the attribute data

- Irrigation sources map
- Land utilization map

- Major crops map
- Population literacy map
- Ration card holders map
- Education map
- Agriculture based people map
- Query based map
- Electric connections

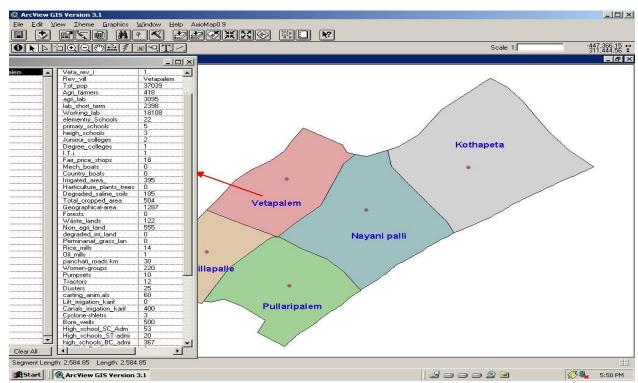


Fig 1: Map with integration of spatial and attribute data of Vetapalem Mandal.

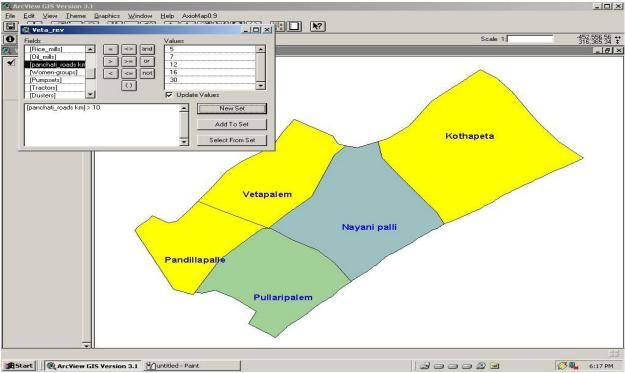
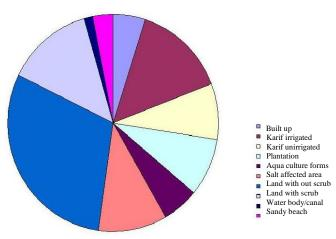


Fig 2: Query based map.

### RESULTS AND DISCUSSIONS

This GIS-based model will help the users in analyzing village level information, to retrieve data/information, make useful queries on spatial and nonspatial database to identify candidate villages/entities; and generate various views or scenarios for taking better decisions.



## Chart: Land use / Land cover Classification of Vetapalem Mandal.

The land use land cover information of the study area is a veritable knowledge base of detailed land related information of the mandal, which can help in scientific planning and development. It is also evident from the fig. that 53.8% of the study area falls under different stages of degradation (Land with/without scrub, salt affected lands), 41.2% of agriculture lands (covering both seasons) and 5% of built up category.

The study area has a *good to moderate* ground water potential. The agriculture is mainly contributed through Canal based and lifts irrigation sources. There is wide scope for improving the irrigation processes during both seasons by implementing optimal ways of utilizing ground water and surface water. The major crops of the study area are paddy, groundnut and aqua-forming.

Measures must be taken to improve salt affected and scrub lands into arable lands and cultivate the fodder/plantations to reduce salt spread. The main reasons for the spread of these salty areas are aquafarming and salt water intrusion as the study area is close to the sea.

Hence there is a need to coordinate information dissemination about new varieties of land forming based on modern agri-based technologies

### CONCLUSIONS

The maps developed in the present project are broad based suited to different users wherein provide Mandal

information at a quick instance and also acts as a store house of experts opinion.

The queries are flexible for an expert user to query for his present conditions and check for the spatial extent and accordingly suggest plans. This can be particularly useful to find the possible drawbacks or potential of an area before going in for any developmental activities of the study area.

Further mentioned that the present work is limited to mandal level, therefore it is needed to incorporate village level spatial components particularly the cadastral maps which has more significance to enhance the utility of the technology to guide and advise the farmer community at their individual land extent level with better accuracy.

### REFERENCES

- Arun charturvedi, SexenaR.K., Tangadge D.B. Block Level Agro-Regionalplanning Integrating remote Sensing and GIS technology, Spatial Information Technology, ICORG INDIA, 2001; volume 2.
- 2. Stan Aronoff, Geographic Information Systems: A management Perspective, WDL Publications, Ottawa, Canada, 1989.
- Baburajan K.B. and Stalin M, Geographic information system for planning rural Development Programs, Journal of the Indian National Cartographic Association, INDIA, 1996; Volume 16.
- 4. Murty Y.V.S., Uday Baskar, Rao S.V.C. and Perumal A., geographical Information Systems and Remote Sensing Applications, ICORG1-997, INDIA, 1997.
- 5. Ulman D. Jeffrey, Principles of Database Systems, Galgotia Publications, 1997.
- 6. Zaffar Sadiq. M.G.S.M., customization in GIS, Short Term Training Course on GIS technology, Center for GIS application, Anna University, INDIA, 2000.
- 7. Ayon Tarafdar and Bal Krishna Community GIS vs GIS Community, GIS@ development, September 2002.
- 8. Carver, S. Participation and Geographic Information: a position paper. ESF-NSF Workshop on Access to Geographic Information and Participatory Approaches using Geographic Information. Spoleto, December 2001.
- Mc Call, M.K. Consultancy on Regional Planning, Mission reports. Planning Support Projects Sri Lanka 22, Phase VI, Zurich, Unpublished Project Report. University of Zurich, Dept of Geography, 1998.
- 10. Mc Call, M.K. Seeking Good Governance in Participatory GIS. A Review of Indigenous Spatial Knowledge, Participatory Processes, and Governance dimensions in Local Level GIS for development. Proceedings of 'Governance and the use of GIS in developing countries', 2002 may; 202: 15-18, at ITC, The Netherlands.

- 11. Shveta Mathur, Sucharita Mookerjee an Bal Krishna Community GIS on Water, GIS@development, December 2001.
- 12. Bryan H Massam, "Spatial search application to planning problem in the public sector", Pergamon Press limited, Oxford, England, 1988.
- 13. Burrough, P.A. "Principles of Geographical Information System for Land Resources Assessment", Clarendon Press Oxoford, England, 1986.
- 14. Chuvieco, E. Integration of linear programming and GIS for Landuse Modeling", International Journal of Geographic Information System, 1993; 7: 77-83.
- 15. Earl Cox "The Fuzzy Systems Handbook A practitioner's Guide to building, Using, and Maintaining Fuzzy System", Academic Pres Limited, London, 1994.
- 16. Ghosal, A and Ghosh, S., "Integration of Remote sensing, GIS and Database management system in Resources planning", Proceedings of t International Space Year conference on Remote Sensing and GIS, Hyderabad, 1992; 369-373.
- 17. Jones, J.W. Decision Support Systems for agricultural development, Systems approaches for Agricultural development", Kluwer Academic Publishers, Netherlands, 1993; 459-471.
- 18. Juiyao Pan, Guiilherme, N. Desouza et.al., "A large scale expert system shell using Fuzzy logic for uncertainty reasoning", IEEE transactions on fuzzy systems, 1998; 6: 34-38.
- 19. Maji A., Krishna. B.D.R., Jehagal, and Velayutham, M. "Dissemination of Soil information for district level planning using GIS", GIS India. 1998; 21-25.
- BAIF-ACWADAM, Thematic Mapping of Adihali-Myllanhalli Waterhd, Arsikere taluk, Hussan district Karnataka, A study report, 2001.
- Kakad B.K. Petare K.J. Neelam G.S. et.al, Integration of Drinking Water within the Watershed Development: A Case Study on Adihalli-Myllanhalli Watershed, Research Report, 2001.
- 22. Kanse, S., Land Information System based on GIS in Adihalli-Myllanhallli Watershed, Project Report, Submitted to GDTA, France, December 2001.
- 23. Sahoo N.R. Jothmani P, and Tripathi G.K. Multicriteria Analysis in GIS Environment, GIS at development, 200038-40.
- Saraf A.K. and Choudary P.R. Integrated Remote Sensing and GIS for Groundwater Exploration and Identification of Artificial Recharge Sites. International Journal of Remote Sensing, 1998; 19: 1825-1841.
- Ravindran A. and Jaishankar J. GIS Based Information System for Village Level Planning, GIS at development, 2000.